

Agenda

- Background
- Why are proposed improvements necessary?
- Proposed project components
- Challenges
- Construction schedule/phasing

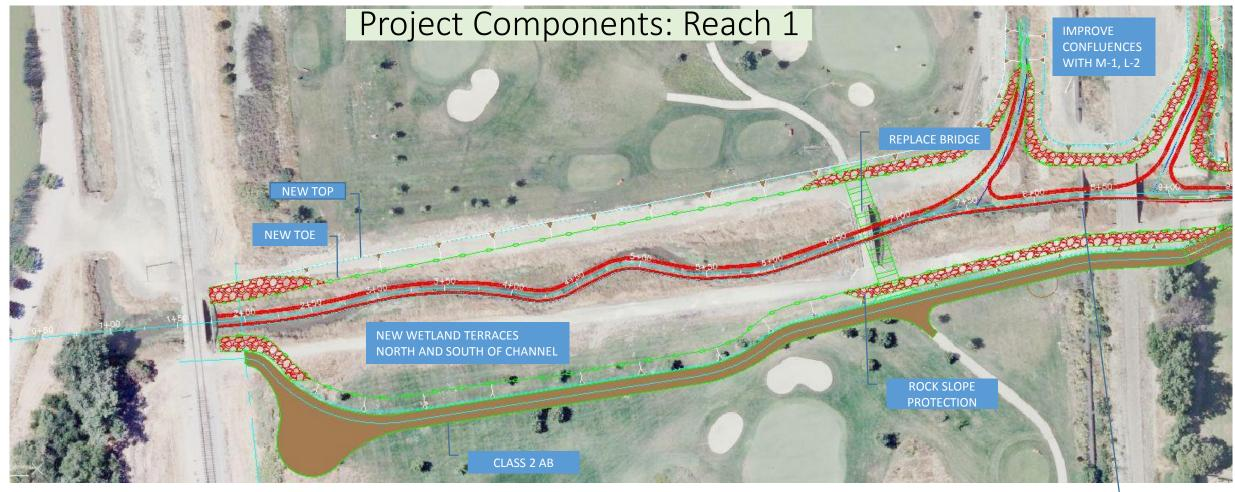


Background (Existing Conditions/Project Reaches):

- Mission Creek between Lemos Lane and Lake Elizabeth is inadequate to convey the FEMA 100-year design peak flow
- At Reach 1, the golf course floods; the existing SFPUC abandoned 48" pipe is currently an obstruction to flow.
- At Reach 2, the 100-year flows overtop the existing top-of-banks into residential areas
- At Reach 3, the 100-year flows constricted at the undersized culverts at Lemos Lane overtop onto the street and flow into Gomes Park and Gomes Elementary School.

Why proposed improvements are necessary

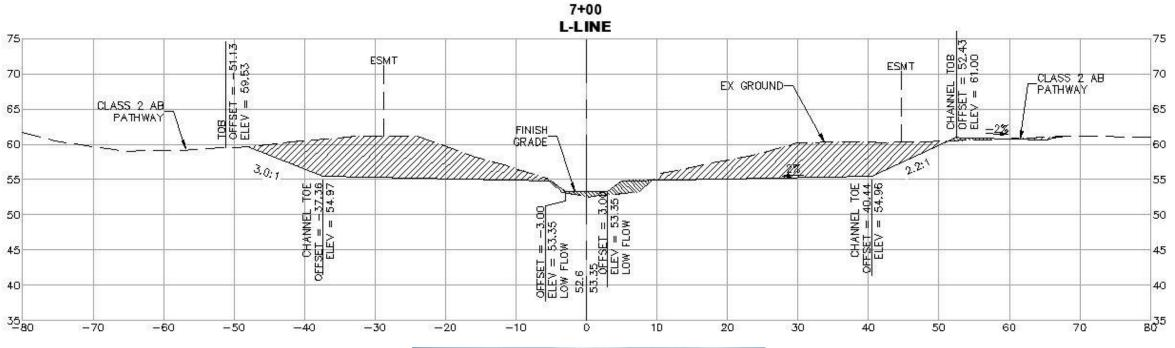
- Increase flood conveyance in the creek to meet FEMA current 100year (one percent annual chance) design storm requirement and minimize future potential flooding
- Construct the improvements before FEMA mapping and updates of the Flood Insurance Rate Map (FIRM). If the floodplain is mapped on the FIRM, the affected property owners (with federal backed mortgages) would be required by law to purchase flood insurance (estimated at \$2,500/year)
- Stabilize eroded slopes using biotechnical bank stabilization control methods, to minimize sediment deposition downstream
- Improve riparian habitat function
- Replanting trees and vegetation with native species



- Widen the channel—create low-flow terraces, set-back banks
- Retain golf course as floodplain
- Replace golf course pedestrian/vehicular bridge
- Remove abandoned 48" SFPUC water pipeline
- Improve the confluences at Lines L-2 and M-1
- Create new wetlands



Reach 1 Cross-section





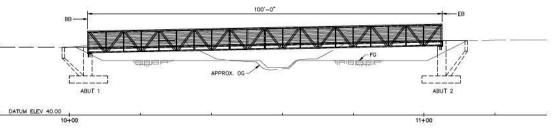
Reach 1 New Features

• Existing Golf Course Bridge



• Proposed Golf Course Bridge





Project Components: Reach 2

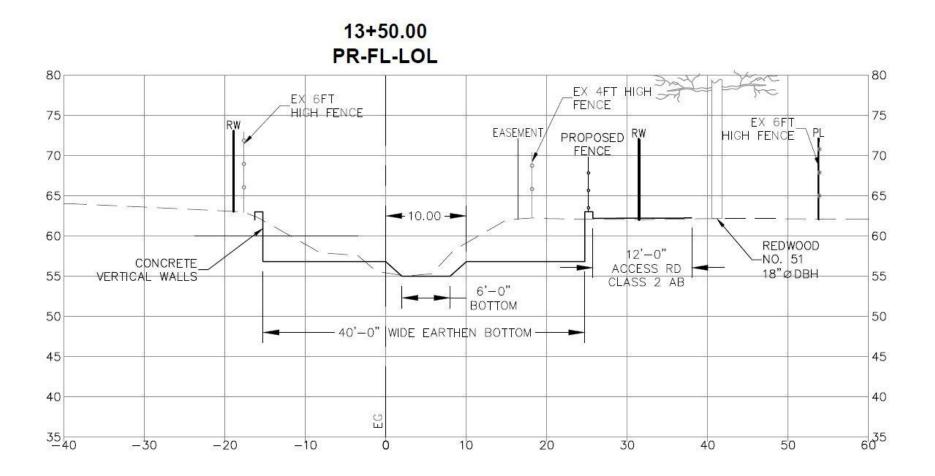


- Existing V-shaped gabion mattress-lined channel will be replaced with vertical channel retaining walls to provide increased width for the channel, earthen bottom with meandering low flow channel and terraced floodplains;
- New low flow channels and terraces;
- Relocation of asphalt pathway;



Reach 2 Typical Cross-section

(Looking Upstream)





Existing V-shaped Gabion Mattress Lined Channel (Looking Downstream)

Reach 2 New Low Retaining Wall

• Sample Vertical Channel Walls Finishes





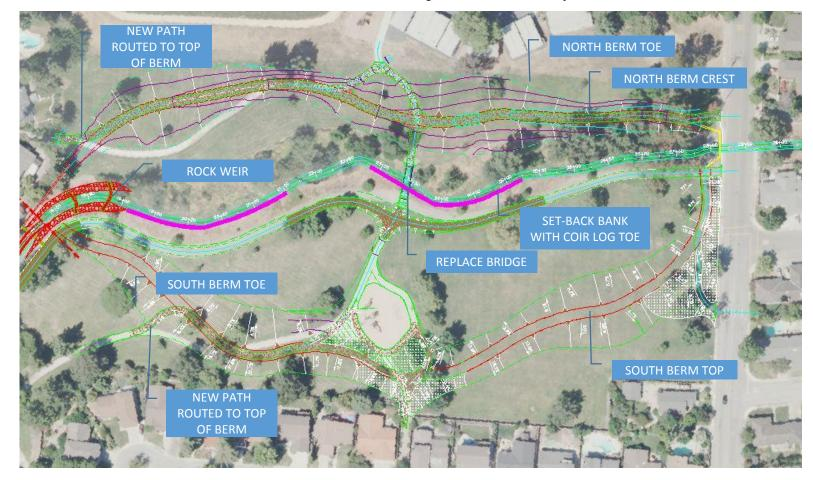


Colorado Split Slate

Antietam Drystack

Yosemite Rock

Project Components: Reach 3







- Work in this reach minimizes impacts to the channel to retain the well-developed riparian corridor
- Low, contoured earthen berms proposed for outside the existing top-of-banks to contain the 100-year flow
- Existing Gomes Park footbridge which currently obstructs 100-year flow will be replaced with single span bridge

- Biotechnical bank stabilization at bank erosion sites along meander bends
- Rock gradient control weirs to stabilize longitudinal profile
- New maintenance access on north side from Lemos Lane

Reach 3 Cross-section

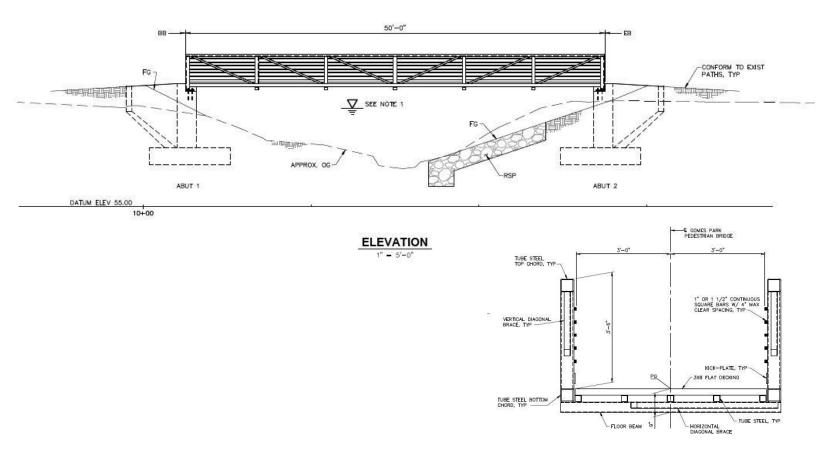
- City park pathways where they intersect new berms will be replaced and will run along the crest of the berms.
- South berm was re-routed south of the playground to retain open space for sports practices in the park





Reach 3 Gomes Footbridge

 Existing footbridge will be replaced with single-span steel bridge







Reach 3 Bank Stabilization

- Existing bank erosion will be stabilized by setting the topof-bank back at two outside meander bends
- Biotechnical coir logs will be installed at bank toes of setback portions





Reach 3 Rock Weirs

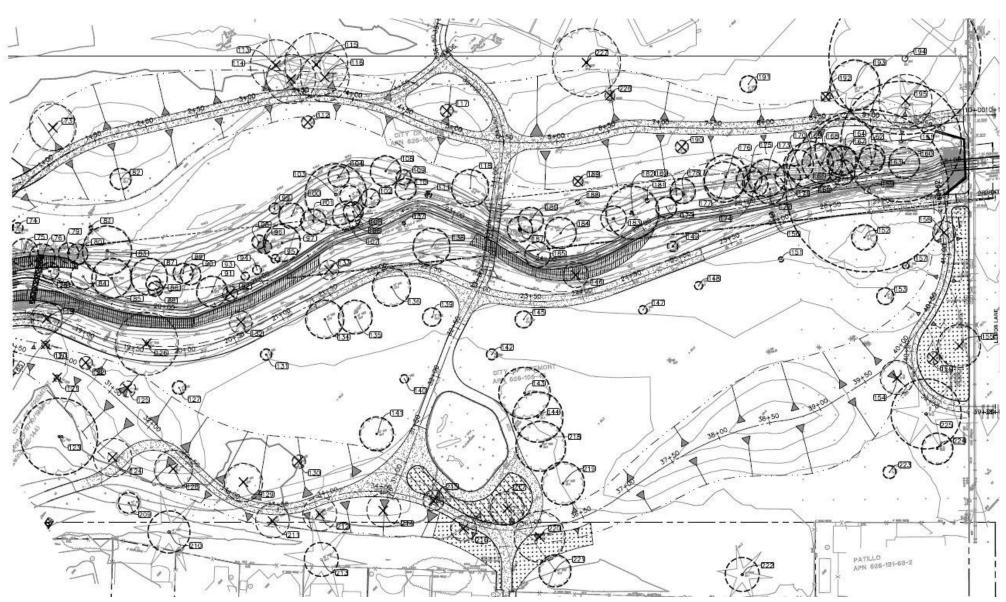
 Rock weirs are proposed for gradient control between Reaches 2 and 3





Tree Removal and Replacement

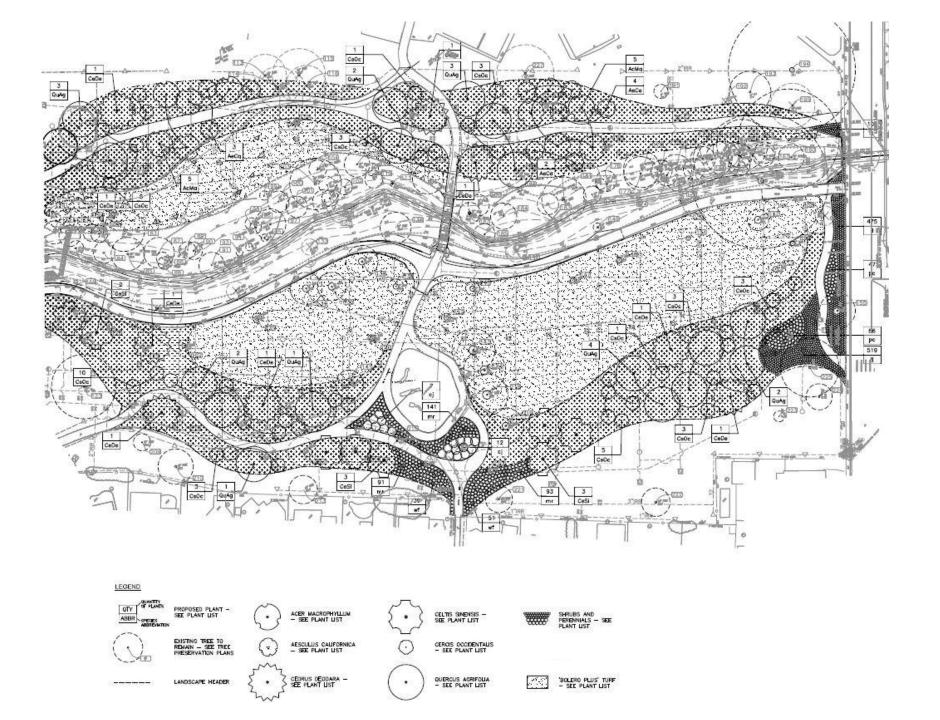
- 15 trees to be removed from Reach 1
- 8 trees to be removed from Reach 2
- 34 trees to be removed from Reach 3



Reach 3 Concept



Preliminary
Park
Landscaping
Plan



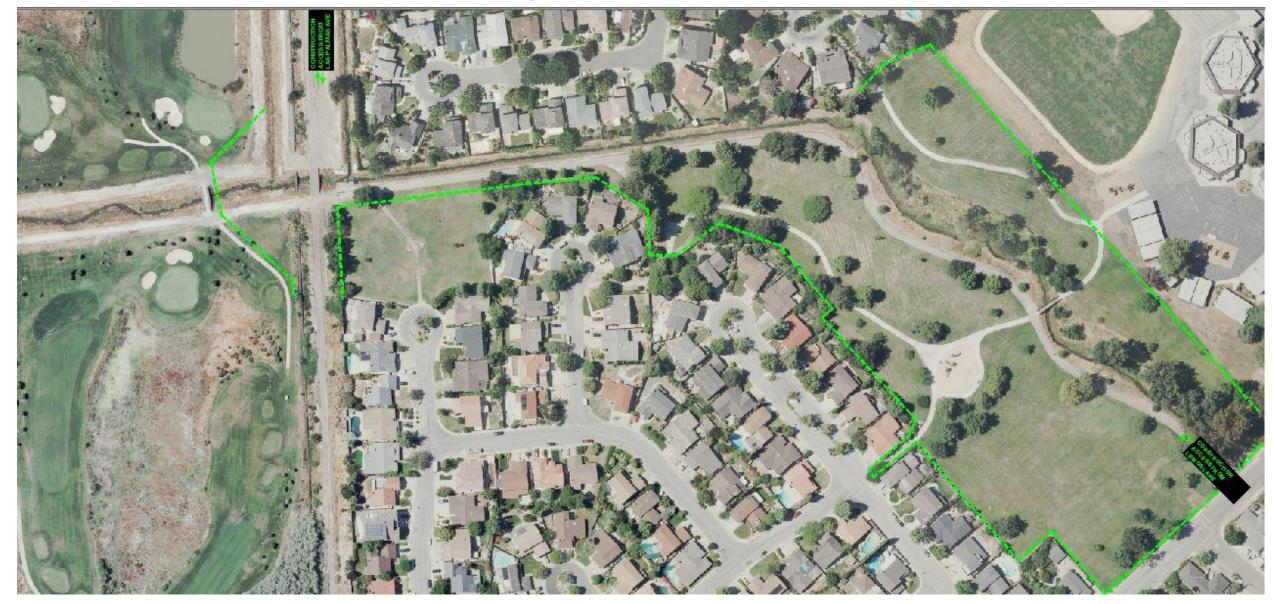
Challenges

- Construction safety
- Constrained Right-of-Way
- Available construction period
- Lots of major construction activities within small constrained areas
- Maintain golf course operations
- Maintain park usage to the extent feasible
- Adjacent to Elementary School
- Adjacent to residential homes
- Lead time for pre-fabricated bridges

Anticipated Construction Schedule

- Advertisement (Pending receipt of all environmental permits): January 13, 2015
- Bid Opening: February 24, 2015
- Award: March 17, 2015
- On-site Construction to begin: April 2015
- Project Completion: December 2015
- Entire work period: April December 2015
- Construction Duration: 130 Working Days (Mondays thru Fridays)
- Construction Hours: 8:00 AM to 5:30 PM
- Construction Parking will be confined to Lemos Lane and will not interfere with school drop-off and pick-up times
- Traffic control may be needed on west side of Lemos Lane and will not interfere with school drop-off and pick-up times (9 am -2 pm only

Construction Fencing



<u>Stakeholders</u>

Alameda County Flood Control and Water Conservation District

City of Fremont Parks and Recreation

Fremont Park Golf Course

San Francisco Public Utility Commission

Union Pacific Railroad

California Department of Fish and Wildlife

U.S. Army Corps of Engineers

Regional Water Quality Control Board

Questions

Project Engineer: Ms. Chien Wang, P.E.

Office Phone No.: 510-670-5552

E-mail: chien@acpwa.org

